# O'Neal Residence Pond Expansion Grading Special Use Permit

PLANNING COMMISSION PRESENTATION

## Existing Conditions



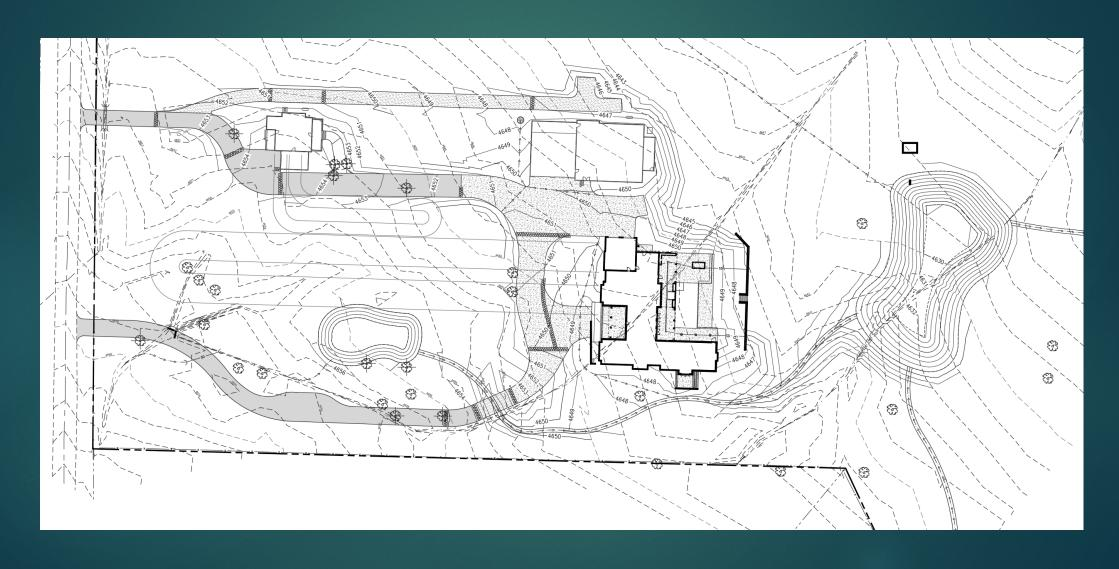
#### Property Description

- ▶ Property Size = 18.13 ac
- Currently undeveloped open pasture
- Surrounding Development
  - ▶ North: Single-Family Development
  - South: Single-Family Development
  - ► East: Single-Family Development & Vacant
  - West: Thomas Creek Road

#### Project Details

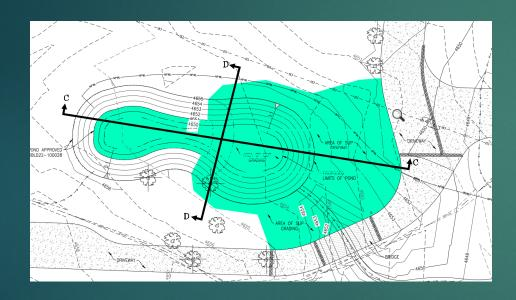
- Most Site Grading already approved with WBLD22-100028
- Grading SUP required for expanding both permitted ponds
  - Variation of Standards to Allow For ±18' cut in lower pond
- Surrounding areas will be fully landscaped
- Additional depth allows for viability of fish and other wildlife
- Site runoff is directed to the ponds
- Excavated material produced will be used for fill under proposed buildings and driveways under associated permit

### Permitted Improvements



### Grading Under Consideration

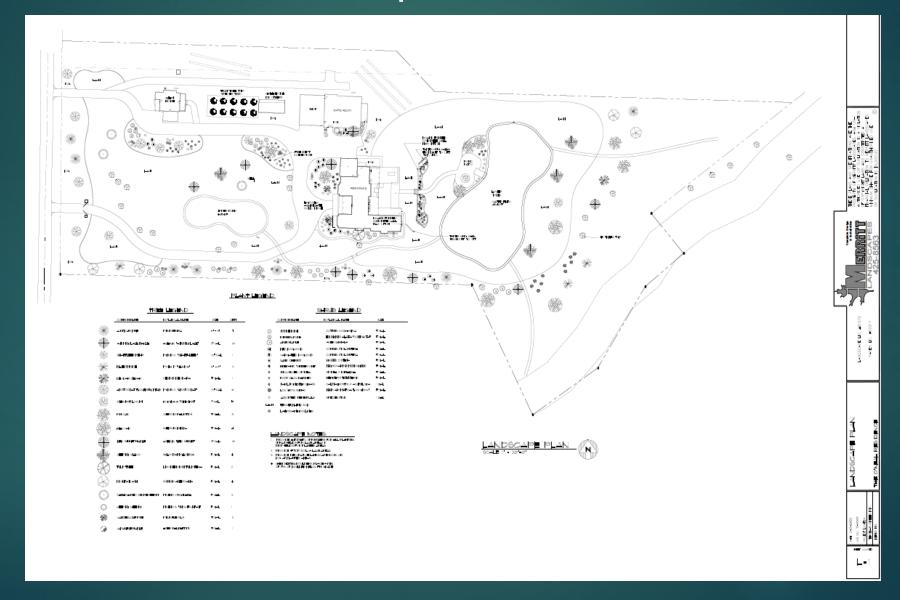
**Upper Pond** 



#### Lower Pond



#### Tentative Landscape Plan



#### Thank You

We request approval of this Grading Special Use Permit application and are available to answer questions you may have about the project.